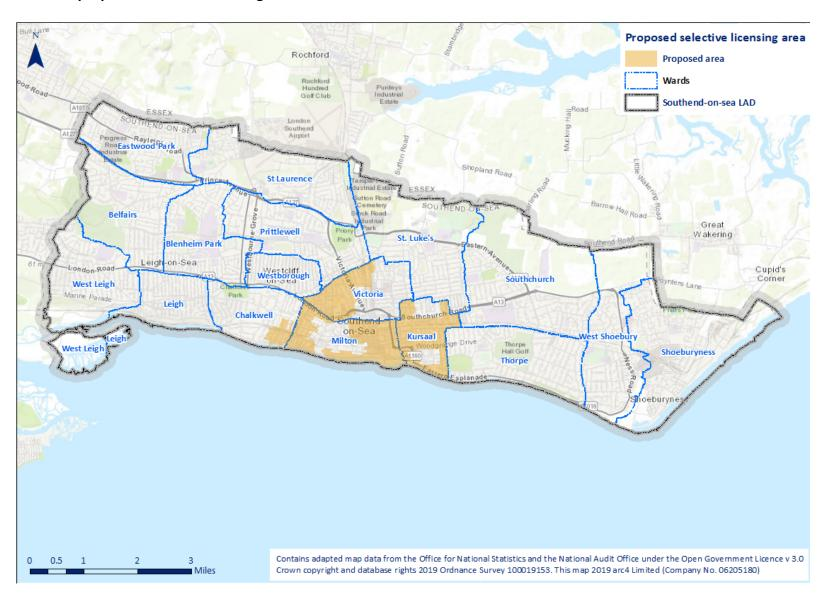
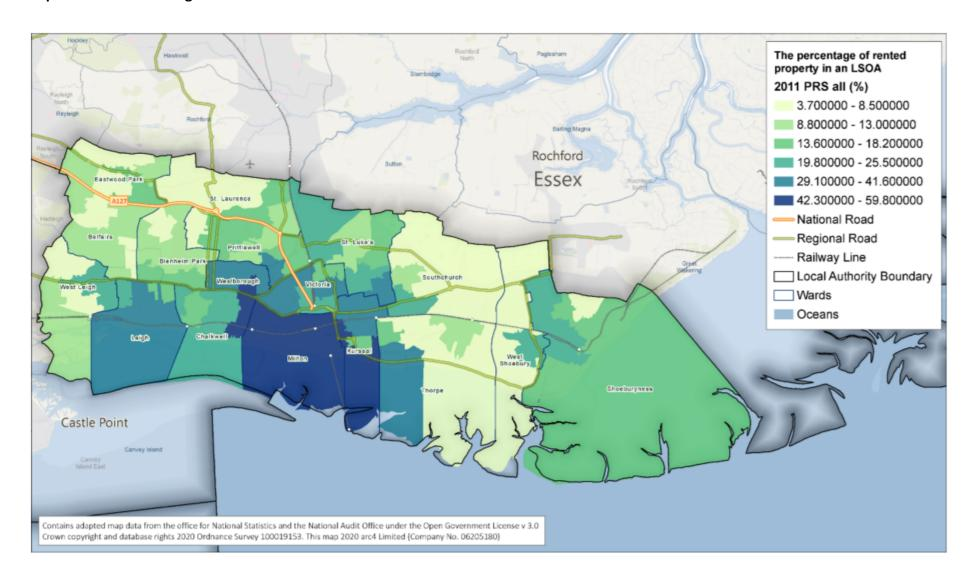
Appendix F

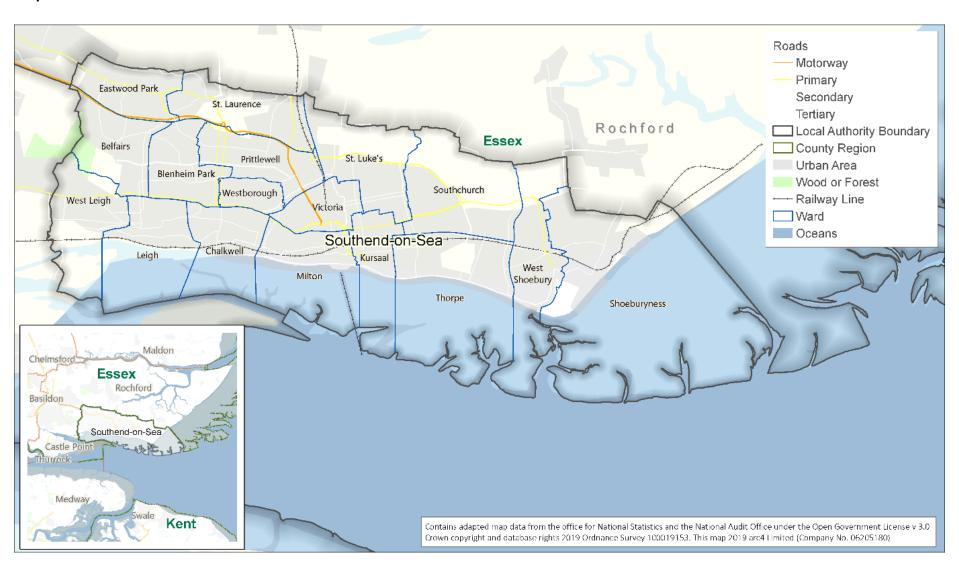
Map of Southend – proposed selective licensing areas

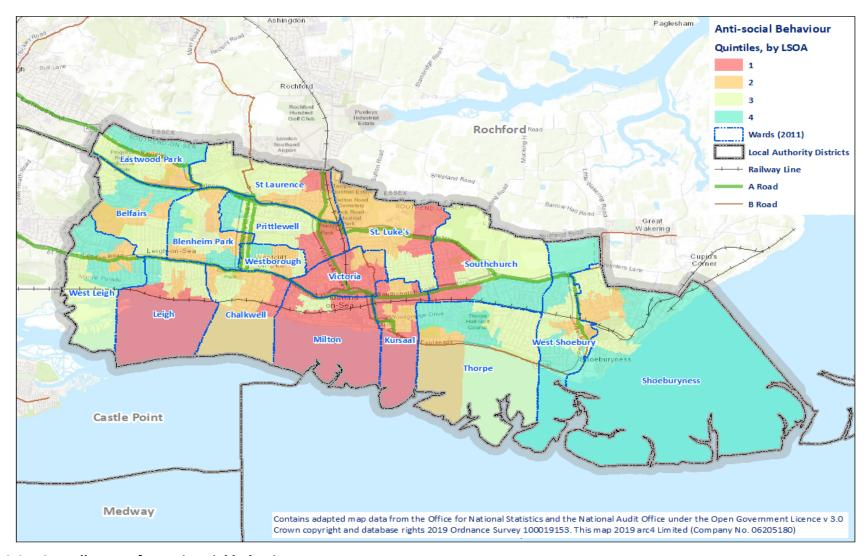


Map 3.1 – Private renting 2011

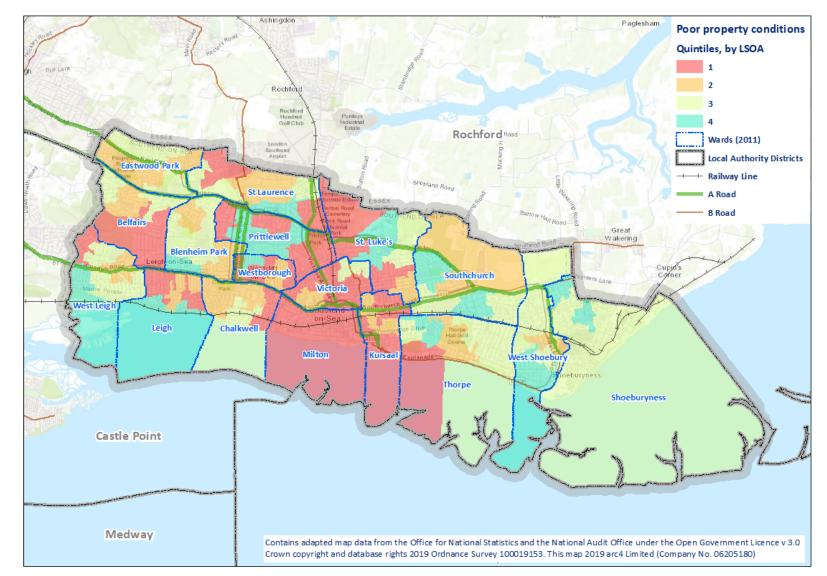


Map 8.1 - Locations





Map 8.2 – Overall scores for anti-social behaviour

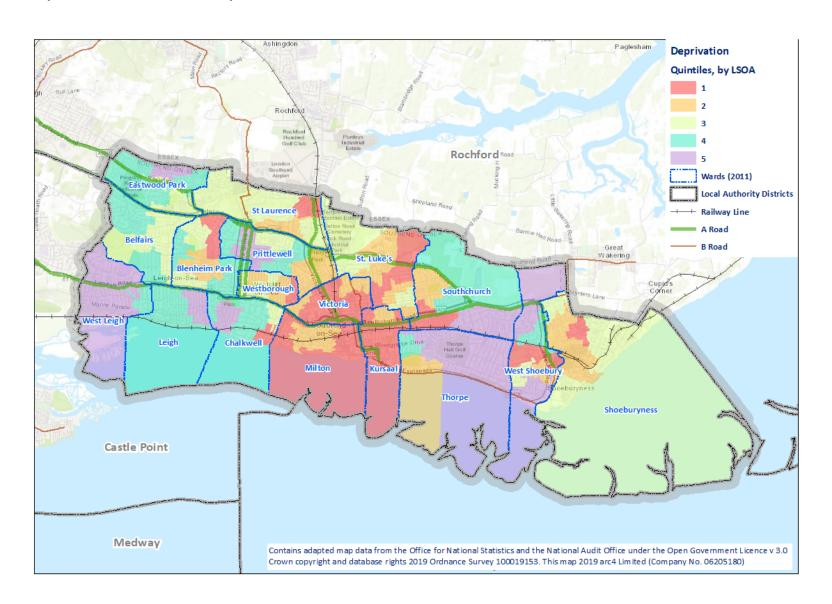


Map

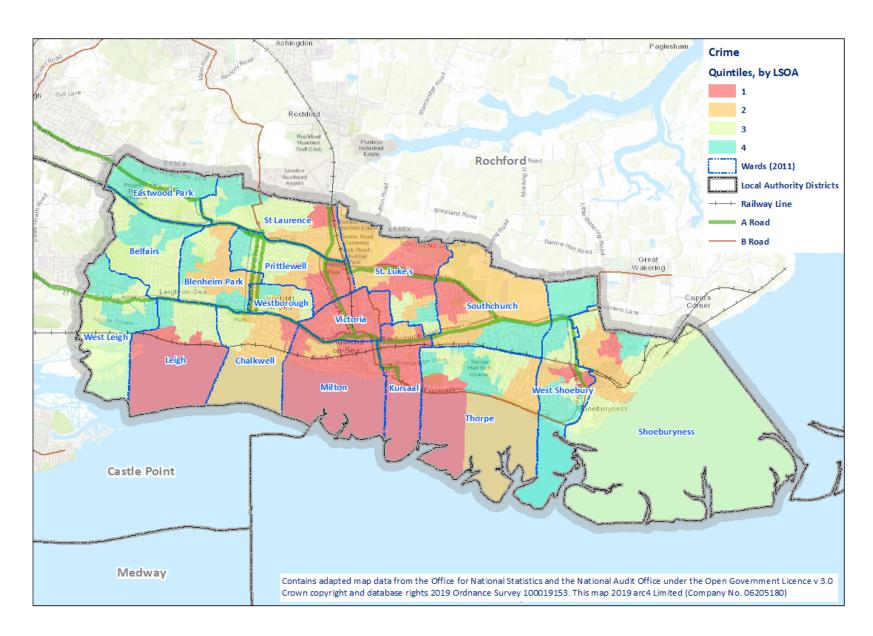
8.3

Overall scores for property conditions

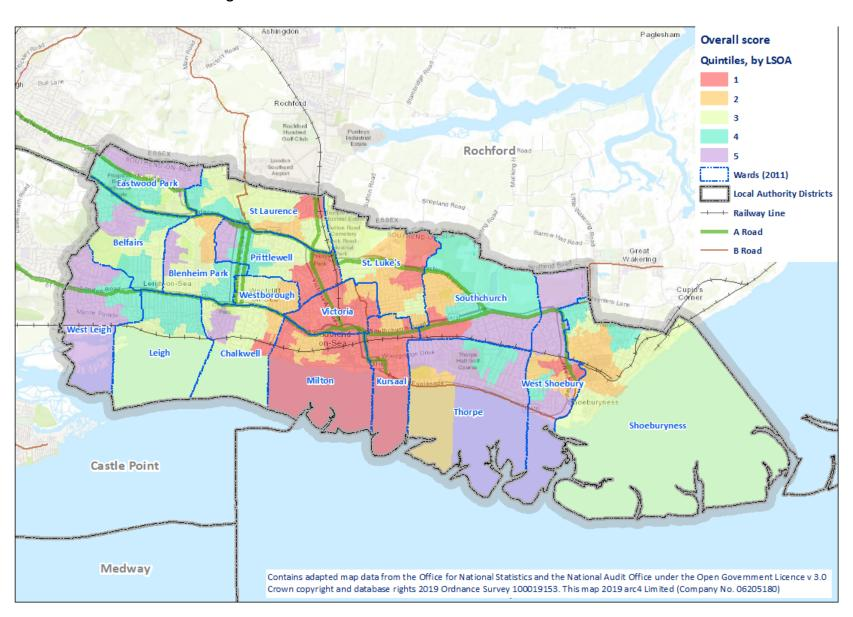
Map 8.4 – overall scores for deprivation



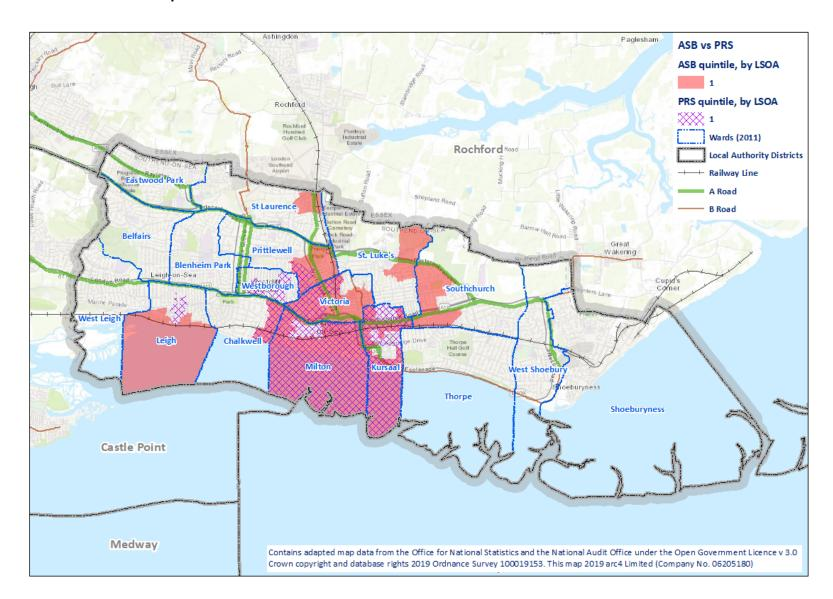
Map 8.5 – overall scores for crime



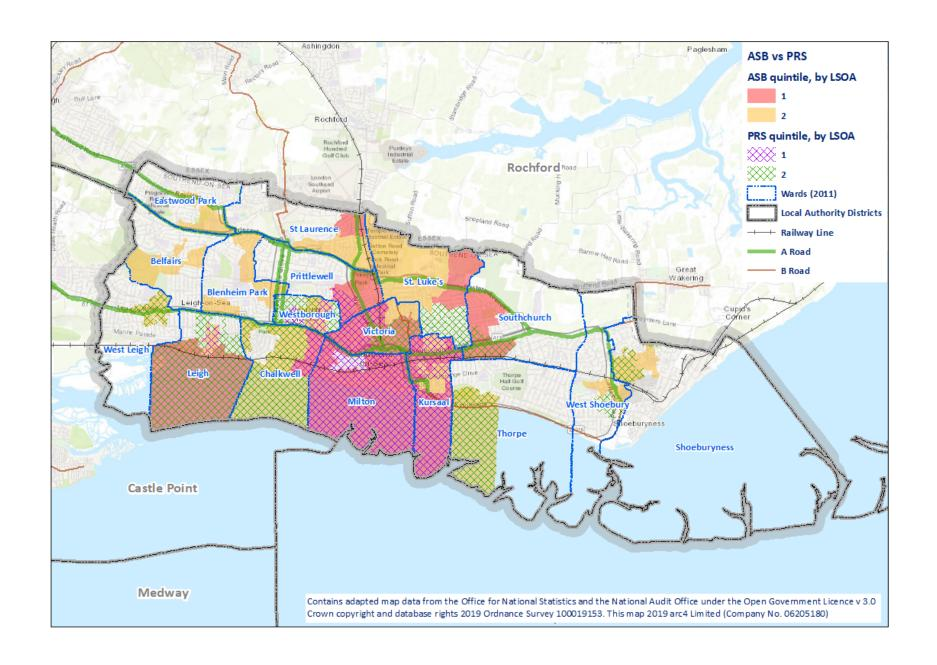
Map 8.6 – overall scores for all four designations



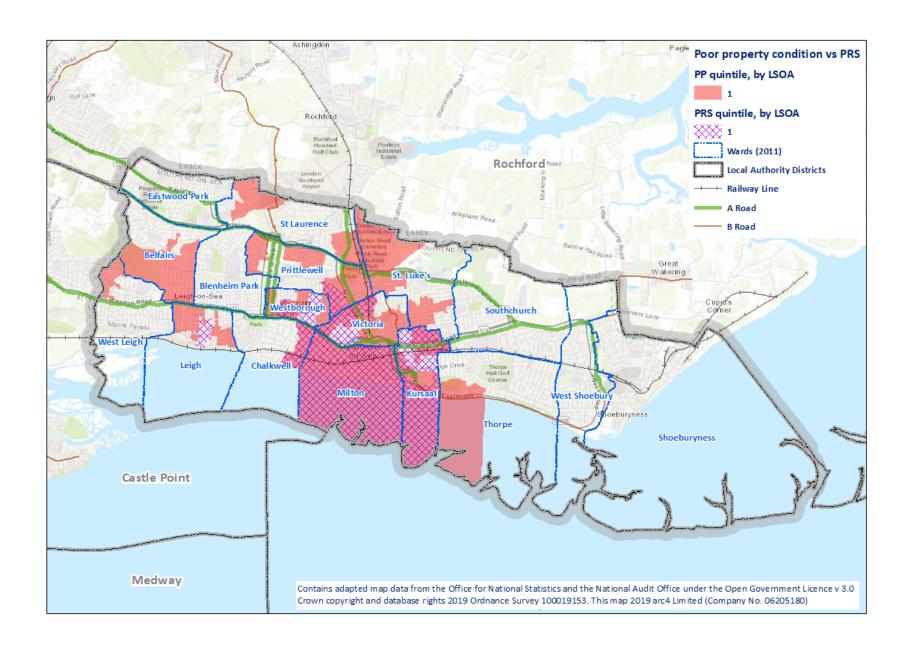
Map 8.7 – anti-social behaviour quintile 1 LSOAs



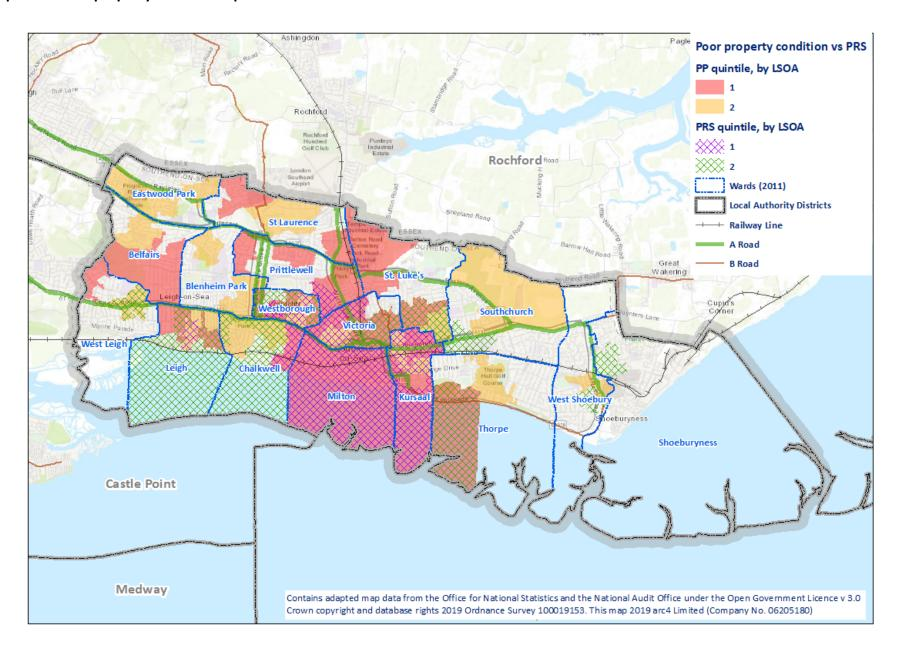
Map 8.8 - Anti-social behaviour quintile 1 and 2



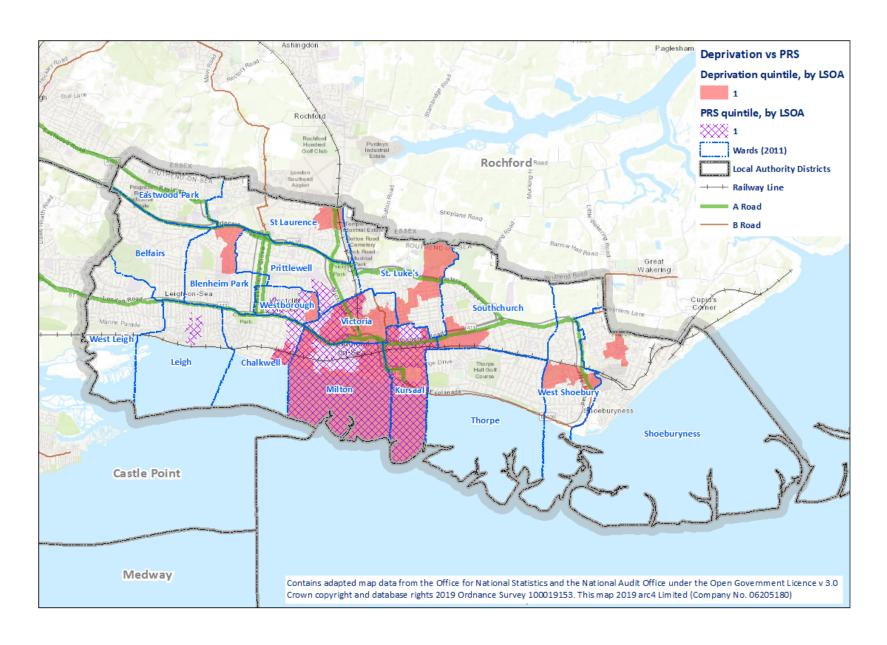
Map 8.9 - Poor property conditions quintile 1 LSOAs



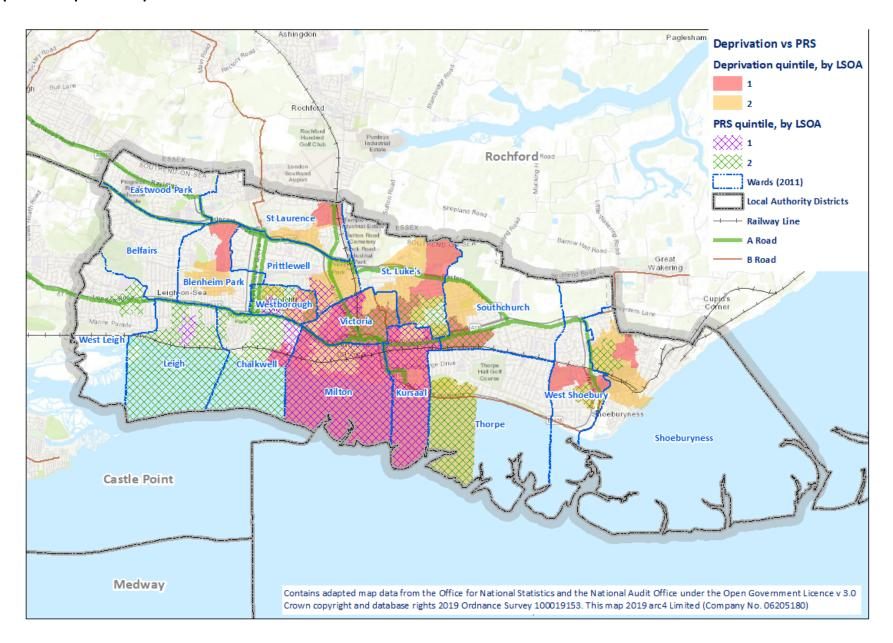
Map 8.10 - Poor property conditions quintile 1 and 2 LSOAS



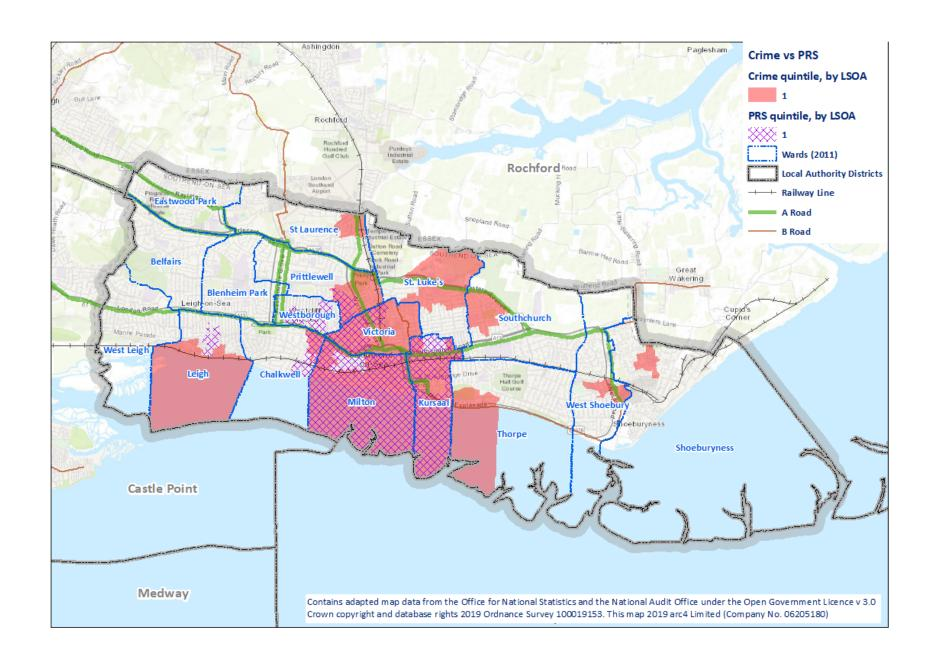
Map 8.11 - Deprivation quintile 1 LSOAs

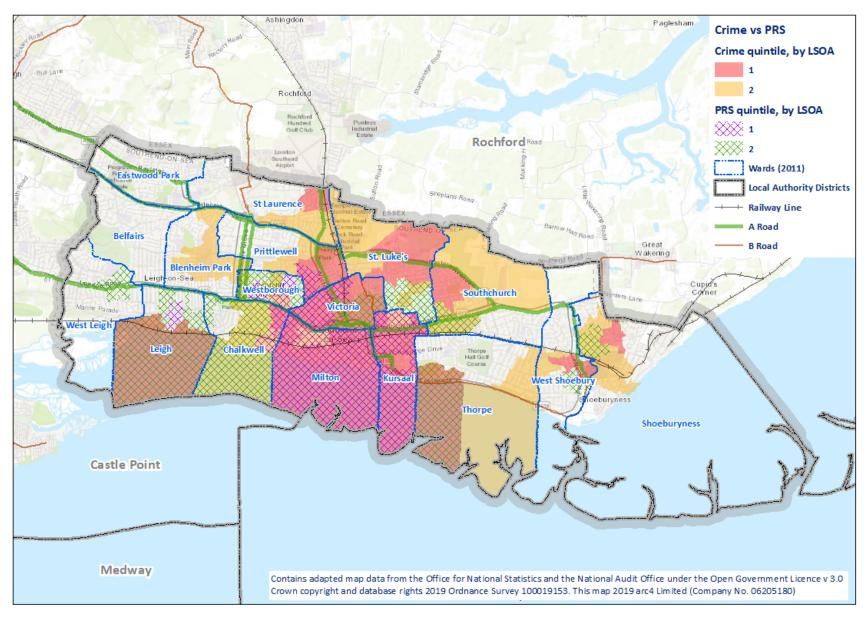


Map 8.12 - Deprivation quintile 1 and 2 LSOAs



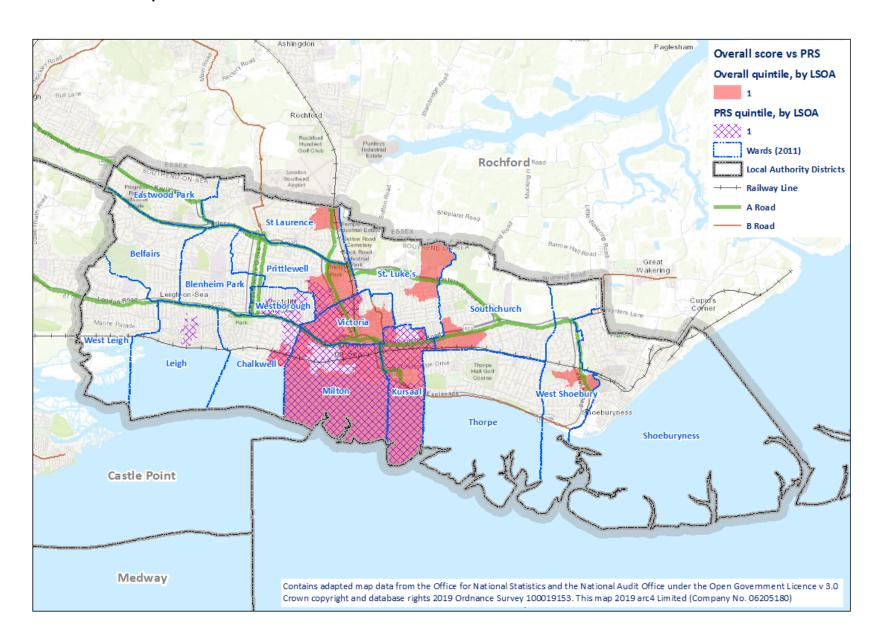
Map 8.13 - Crime quintile 1 LSOAs





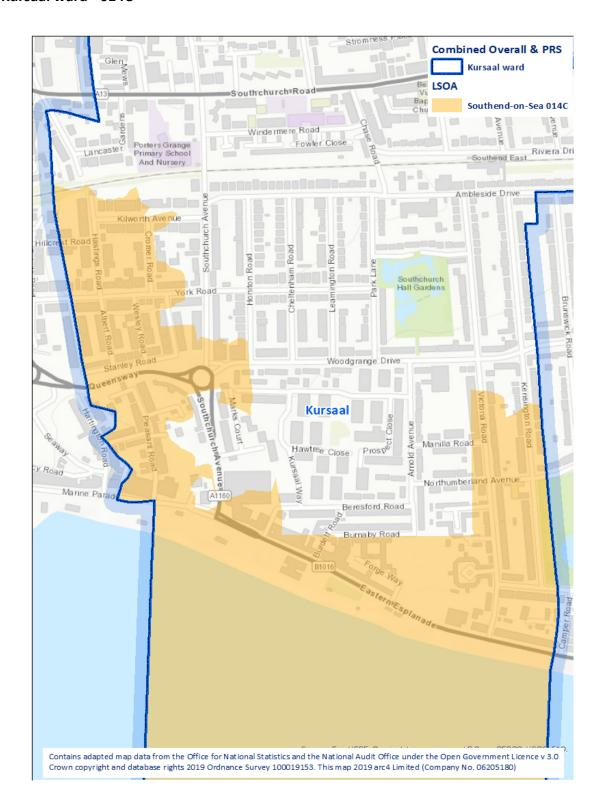
Map 8.14 – Crime quintile 1 and 2 LSOAs

Map 8.15 - Overall scores quintile 1 LSOAs

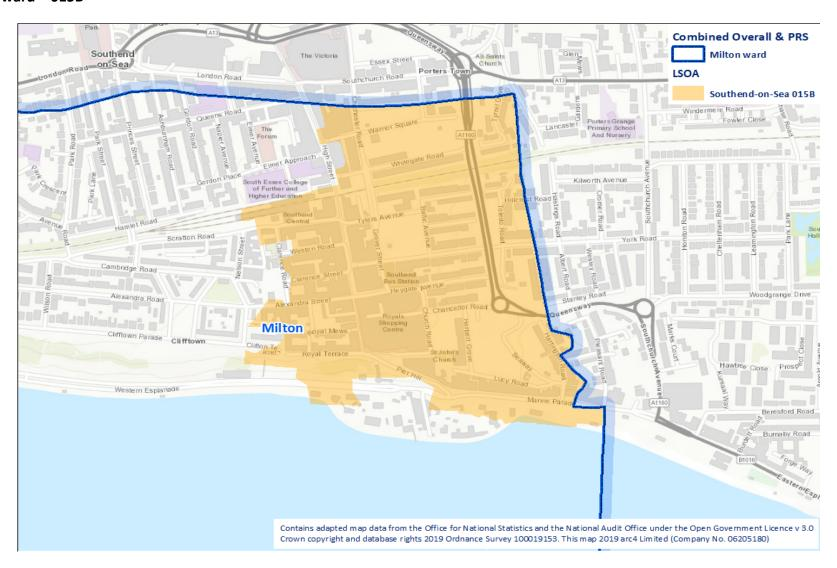


Street maps for the proposed LSOAs

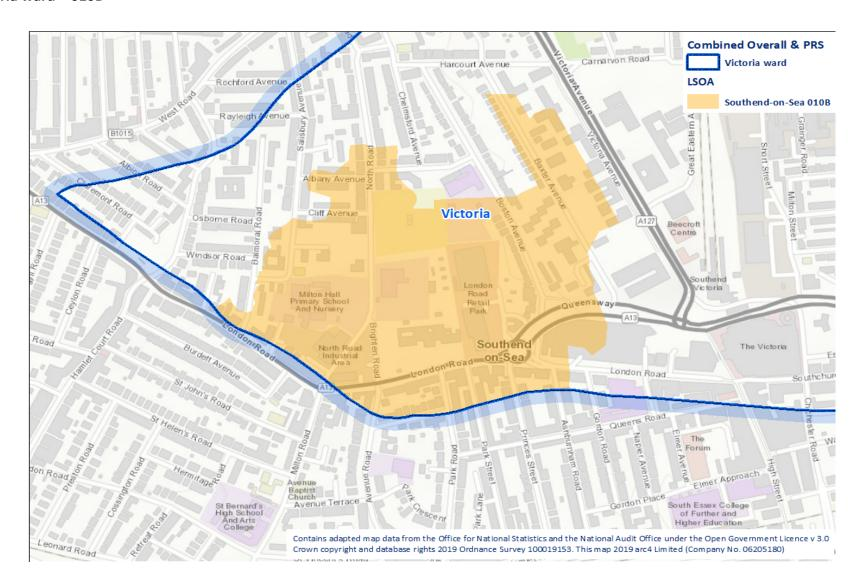
Kursaal ward - 014C



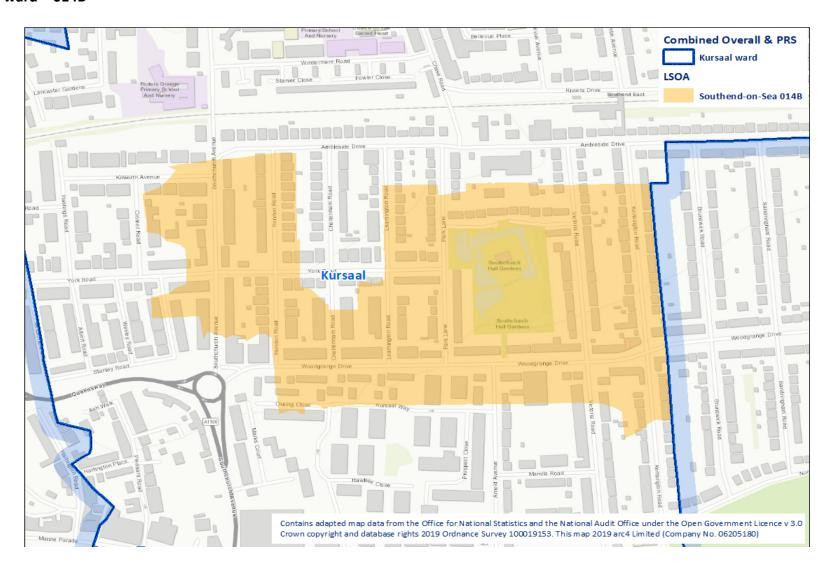
Milton ward - 015B



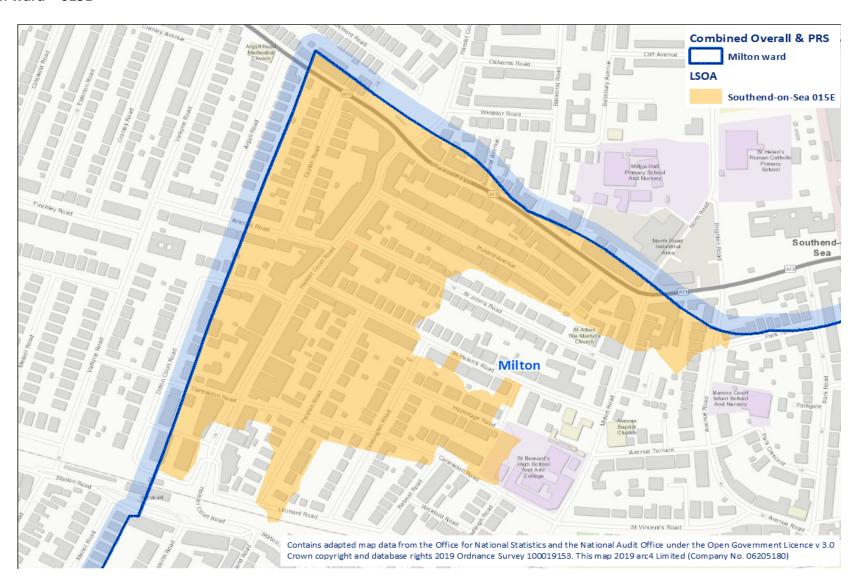
Victoria ward - 010B



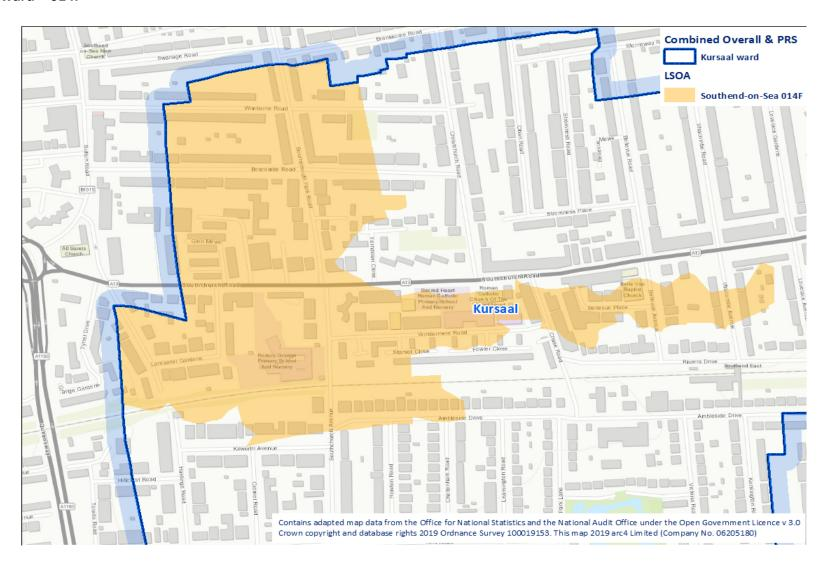
Kursaal ward - 014B



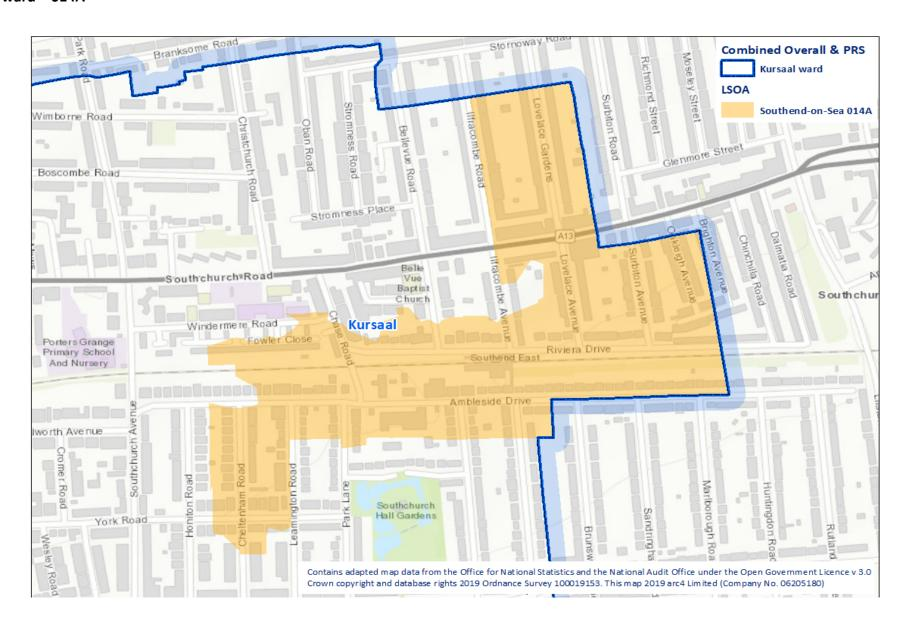
Milton ward – 015E



Kursaal ward – 014F



Kursaal ward - 014A



Milton ward - 015A

